WETLAND MAPPING CONSORTHUM

Mapping With Ecological Site Descriptors

Richard A. Weber, P.E., Wetland Hydraulic Engineer, NRCS



Hosted by the Association of State Wetland Managers
Supported by the McKnight Foundation



If you have any technical difficulties during the webinar you can send us a guestion in the webinar question box or call Laura at (207)892-3399during the webinar.

AGENDA



- Welcome and Introductions (5 minutes)
- WMC Webinar Recordings/Schedule (5 minutes)
- Mapping With Ecological Site Descriptors (60 minutes)
- Question & Answer (15)
- Wrap up (5 minutes)

ASWM WEBINAR SERIES MODERATOR

Marla Stelk, Policy Analyst

Association of State Wetland Managers



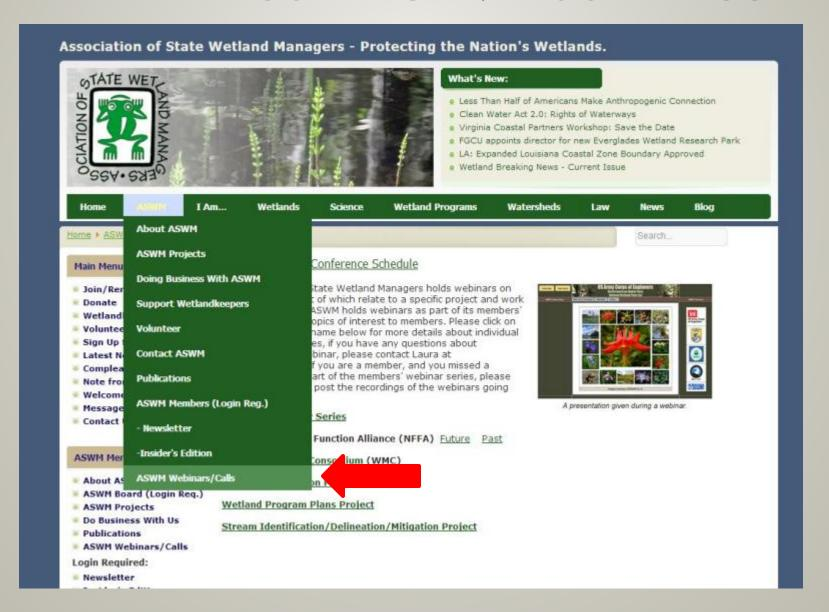
PRESENTER



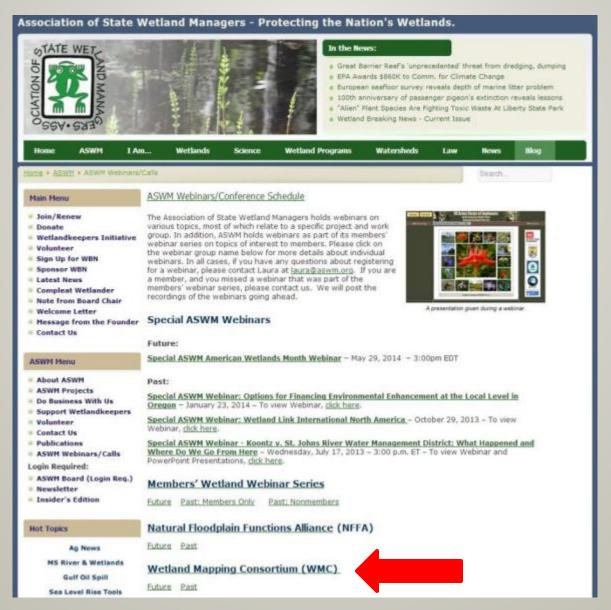
Richard A. Weber, P.E.

Wetland Hydraulic Engineer USDA NRCS Wetland Team

WEBINAR SCHEDULE/RECORDINGS



WEBINAR SCHEDULE/RECORDINGS



WMC WEBINAR POSTED FROM DEC. 17, 2014

State Offsite Methods for Wetland Determinations in the Prairie Pothole Region of IA, MN, ND and SD



Jason Outlaw USDA NRCS



Part 1: Introduction - Marla Stelk, Policy Analyst, ASWM Presenter: Jason Outlaw, USDA Natural Resources Conservation Service



Part 2: Jason Outlaw, USDA Natural Resources Conservation Service



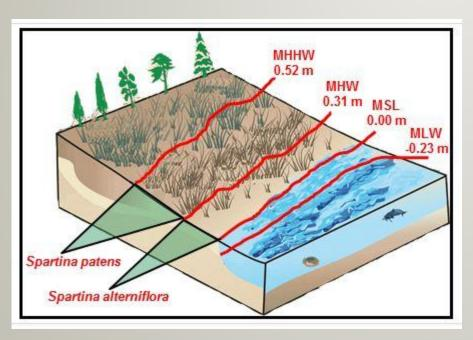
Part 3: Jason Outlaw, USDA Natural Resources Conservation Service



Part 4: Questions and Comments

NEXT WMC WEBINAR:

FEBRUARY 3, 3PM ET



An Overview of NOAA's MAPTITE Tool for Coastal Restoration Planning by Christopher Paternostro, NOAA

JOIN ASWM: BECOME A MEMBER AND/OR DONATE



www.aswm.org



IT WILL TAKE US A FEW MOMENTS TO MAKE THE SWITCH....



