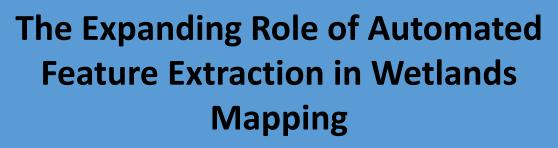


Association of State Wetland Managers and the U.S. Fish and Wildlife Service Wetland Mapping Consortium Webinar Series



April 21, 2021 3:00 pm – 4:30 pm Eastern

#### **Webinar Presenter:**

 Sean MacFaden, University of Vermont Spatial Analysis Laboratory



Photo courtesy of Andy Robertson, Saint Mary's University of Minnesota

### Welcome

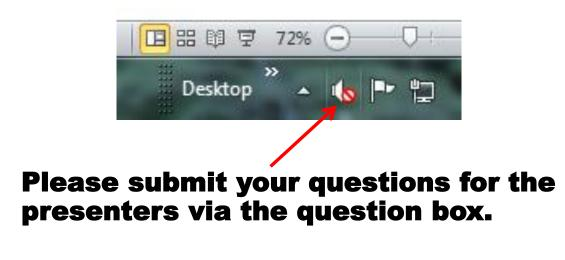


If you have any technical difficulties during the webinar you can send us a question in the webinar question box or call Laura at (207) 892-3399.

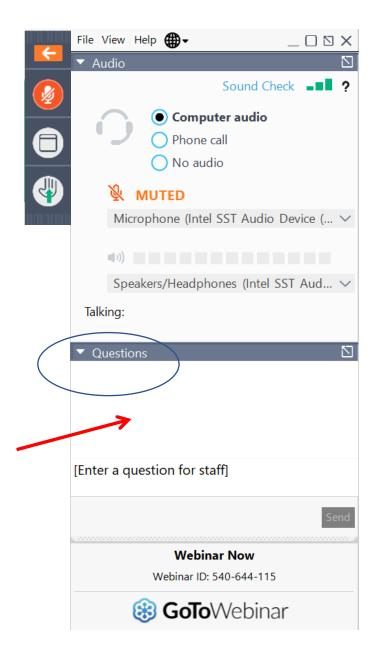


# Webinar Tech Tips

If you are using the telephone to listen to the webinar, please mute both your computer's microphone <u>and</u> speakers



<u>TIP</u>: Close out other non-essential programs on your desktop





## Agenda



Welcome & Introductions

(10 minutes)

- Presentations
- (50 minutes)
- Q&A

(20 minutes)



### How to Access Information about ASWM Webinars

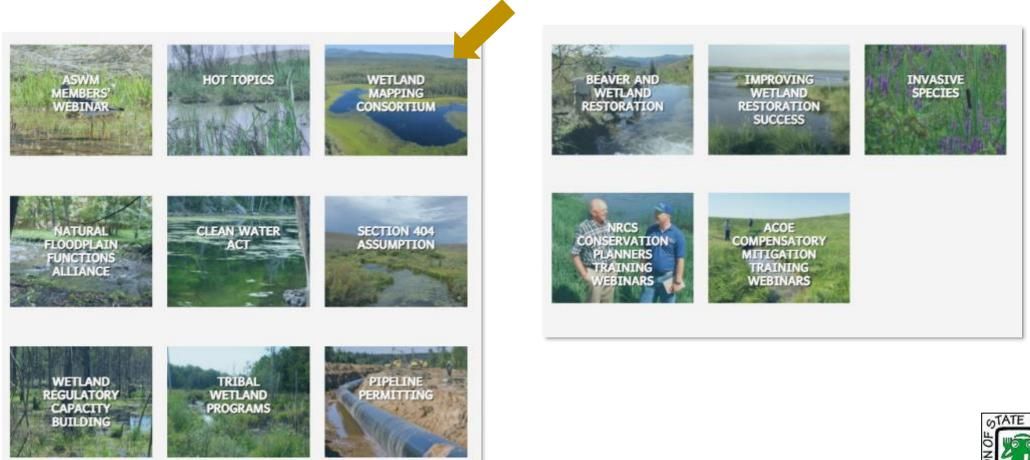


The Association of State Wetland Managers is a nonprofit membership organization established in 1983 to promote and enhance protection and management of wetland resources, to promote application of sound science to wetland management efforts and to provide training and education for our members and the public.



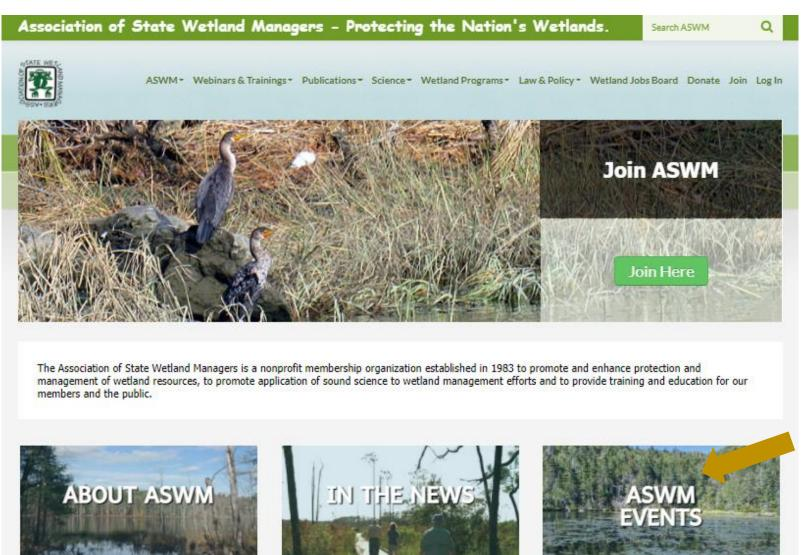


### **ASWM Webinar Series**





### How to Access Information about ASWM Webinars





### **ASWM Events**

#### UPCOMING WEBINARS



Wetland Mapping Consortium Webinar The Expanding Role of Automated Feature Extraction in Wetlands Mapping Wednesday, April 21, 2021- 3:00 pm-4:30 pm Eastern More information and registration are available here.



ASWM Members' Webinar Series Technology for Manual Delineation, Confirmation and Characterization of Wetlands: ESRI's Wetland Identification Model (WIM) and More Wednesday, April 28, 2021 – 3:00-5:00 p.m. ET More Information and registration are available here.

VIEW ALL WEBINARS AND TRAININGS HERE

#### RECENT RECORDED WEBINARS



Section 404 Assumption Webinars

Conducting Federal-State/Tribal Regulatory Crosswalks for Clean Water Act Section 404 Assumption Held Monday March 22, 2021 More information and recording is available here.

Findings from ASWM's Multi-Year Clean Water Act Section 404 Assumption Project Held Monday March 16, 2021 More information and recording is available here.



Beavers and Wetland Restoration Webinar Beaver Restoration for Climate Resiliency Held Thursday, March 10, 2021 More information and recording is available here.



#### **ASWM BENEFITS OF MEMBERSHIP**

- Free Participation in our Member's Only Wetland
  Webinar Series
- Exclusive access to Member's Webinar recordings
- Free Certificates of Participation for all ASWM webinars\*
- Free Subscription to the Association's bimonthly membership newsletter, Wetland News
- Free Subscription to the Association's weekly news bulletin, Insider's Edition
- Reduced Rates for Participation in ASWM Workshops and Training Sessions
- Opportunities for Involvement in ASWM Committees

- Voting rights in elections of the Board of Directors and all issues presented to members to vote
- Access to a Robust Online Collection of Wetland References
- Access to a National Network of Wetland
   Professionals
- A Sense of Pride Knowing That You Have Directly Supported Active Wetland Conservation Efforts Nationwide
- Corporate group memberships (11-20+ people) also include logo placement on ASWM's website homepage with a live link
- For a detailed description of benefits, <u>click here</u>.



\*Non-members pay a \$25.00 administrative fee for each requested Certificate of Participation.

#### https://www.aswm.org/join-aswm

### **Certificates of Participation**

#### Who can get Certificates of Using *ClassMarker* to Download your **Certificate of Participation Participation?** You will need to create a unique username and You must be a participant during the entire **live** password for each certificate. webinar presentation. This will take you to the "test" where you will **certify** You must have registered under your own name your participation. If you certify your participation, click "yes." or if part of a group, verify your participation. You will be prompted to download your certificate. If You are responsible for sending the ASWM you cannot download, go back into *ClassMarker* certificate to your accrediting organization. using your password to print. *Do not pay twice to* download.

A link to a page with instructions will be sent to everyone who registered in an e-mail one hour after the webinar ends.

Use the link you are sent to access today's webinar certificate page on the <u>ClassMarker</u> <u>site</u>.

Certificates are free for members and **\$25 per certificate for non-members** if claimed no later than 60 days from the live presentation. After 60 days, certificates are \$25 regardless of membership status. Certificates must be requested within one year of the live presentation.

For assistance , please contact Laura Burchill laura@aswm.org or (207) 892-3399.



### **Today's Moderator**

#### **Bill Dooley**

**Policy Analyst** 

Association of State Wetland Managers






### **Today's Presenter**

#### Sean MacFaden

**Geospatial Analyst** 

University of Vermont Spatial Analysis Laboratory





### Changing Over to Presenter's Computer



# **Questions?**

### Sean MacFaden sean.macfaden@uvm.edu



# Thank you for your participation!



