Wetland Mapping Consortium Presents:


Mapping Thirty Years of Wetland Surface Water Dynamics Using Landsat Satellite Imagery: Implications for Climate Change and Species Management

> Presented By: Meghan Halabisky, Ph.D. with Conservation Science Partners and The University of Washington Amanda Kissel, Ph.D. with Conservation Science Partners



Hosted by the Association of State Wetland Managers Supported by the U.S. Fish & Wildlife Service






Agenda

- Welcome, General Info & Introductions - 10 minutes
- Webinar Presentation 40 minutes
 - Meghan Halabisky 25 minutes
 - Amanda Kissel 15 minutes
- Question & Answer
 20 minutes





Welcome!

If you have any technical difficulties during the webinar you can send us a question in the webinar question box or call Laura at (207) 892-3399.



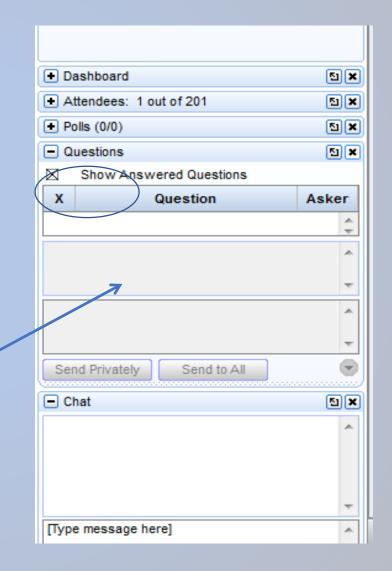
Webinar Tech Tips

If you are using the telephone to listen to the webinar, please mute both your computer's microphone and speakers



Please submit your questions for the presenters via the question box.

Tip: Close out other non-essential programs on your desktop





Webinar Schedule and Recordings

Association of State Wetland Managers - Protecting the Nation's Wetlands.



ASWM Upcoming Webinars

- Wetland Mapping Consortium (WMC) Webinar: Mapping Thirty Years of Wetland Surface Water Dynamics Using Landsat Satellite Imagery: Implications for Climate Change and Species Management - 6/20/19
- EPA Region 10 Tribal Wetland Training Webinar: Balancing Tribal Economic Development, Sustainable Cultural Uses and Wetland/Aquatic Resource Protection and Restoration - 6/25/19
- For a complete list of ASWM Webinars, go here.

ome	ASWM	I Am.	Webinars & Trainings	Publications	Science	Wetland Programs	Law & Policy	Jobs





Main Menu

- Join/Renew
- Contact Us
- Wetland Breaking News Current. Issue
- Webinars
- ASWM Publications
- Wetlands One-Stop Mapping
- Donate Volunteer

Member's Login



Clean Water Act Section 401 Comment Letters Submitted

The Association of State Wetland Managers (ASWM) submitted a comment letter regarding pre-proposal recommendations to the U.S. Environmental Protection Agency as they examine the Section 401 Handbook as directed by Executive Order 13868, Promoting Energy Infrastructure and Economic Growth. ASWM recommends no changes to the scope of water quality review for \$401 certifications and no restrictions on the types of conditions that states or tribes may judge to be reasonably appropriate to include in a certification. ASWM also rejects overly restrictive review times. The full comment letter can be read here. ASWM also signed on to a group comment letter regarding EPA's review of the Section 401 Handbook, along with 9 other state associations and non-governmental organizations that can be accessed here.






New Pipeline Permitting Resources For States and Tribes

ASWM announces the availability of a range of new tools and resources designed to help states and tribes build program capacity related to aquatic resource permitting of oil and gas pipeline projects. Though mostly focused on ASWM's findings and products, the web resource also







Contemporary Issues & Lessons Learned

 ASWM Wetland Communications Case

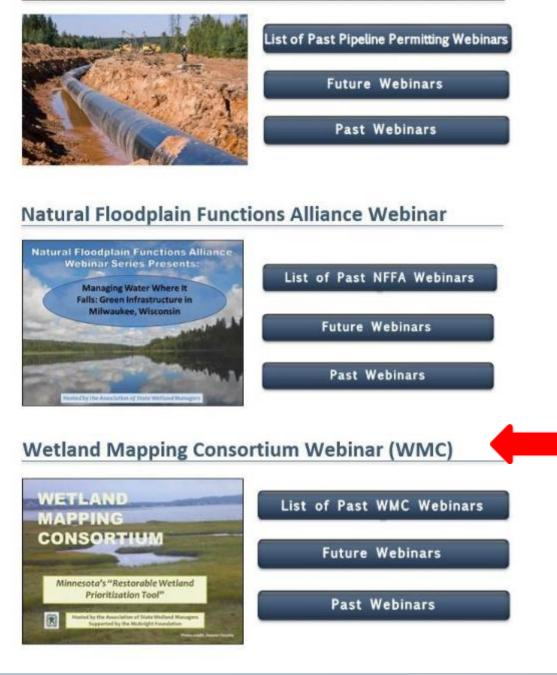
Studies Project Report

Paraman and Linhility 6.



Webinar Schedule and Recordings

ASWM Pipeline Permitting Project Webinar Series





Future Schedule

- Wednesday, August 14, 2019 3:00 PM Eastern
 - Mapping Wetland Inundation and Wetland Change using NAIP and Landsat Imagery and Google Earth Engine
 - Qiusheng Wu, Ph.D., University of Tennessee, Knoxville
 - Dr. Melanie Vanderhoof, USGS
- Wednesday, September 11, 2019 3:00 PM Eastern
 - Minnesota Wetland Inventory Update: Lessons Learned and Future Directions
 - Steve Kloiber, Minnesota Department of Natural Resources



Webinar One-Stop Mapping

Main Menu

- · Join/Renew
- · Contact Us
- · Wetland Breaking News Current
- Issue
- · Webinars
- ASV/M Publications
- Wetlands One-Stop Mapping
- Donate
- Volunteer

Member's Login



Remember Me



Create an account > Forgot your username? Forgot your password?



Support the Association of State Wetland Managers While Searching or Shopping Online

goodsearch



How to use Amazon Smile



WETLANDS ONE-STOP MAPPING

The Association of State Wetland Managers in collaboration with Virginia Tach's Conservation Management Institute (CMI) and the U.S. Fish and Wildlife Service's Northeast Region created Wetlands One-Stop Mapping to provide easy online access to geospatial data on wetlands and soils produced by federal and state agencies. The U.S. Fish and Wildlife Service (FWS), through its National Wetland Inventory (NWI), has produced wetland geospatial data for most of the country. While



s post data on their own sites, there is not a single place to go for these data. Watlands One-Stop Mapping provides links to these

and other websites. It provides online access to classification tools for adding hydrogeomorphic-type to wetland inventory data and the results of NWI+ projects (maps and reports). The geospatial information is linked to aerial imagery (and topographic maps) through ESRI's ArcGIS (including ArcGIS Explorer) for easy viewing of wetlands, their characteristics, and functions for areas where NWI+ data are available.

The website also provides links to other federal and state websites that contain information on wetlands and geospatial wetland data. Among the national datasets accessible via Wetlands One-Stop Mapping are the NWI's wetlands mapper, USDA's web soil survey, USGS's national hydrography data and hydrologic units (HUCs). Links are also provided to NaturaServe Explorer and the U.S. National Vegetation Classification Hierarchy Explorer along with guidance on how to extract descriptions of wetland plant communities from those sites for specific areas of interest.

Wetlands One-Stop Mapping Links by Subject

NWI

National Wetlands Inventory (NWI)

- FWS Wetlands Mapper
- Wetland Primer
- Federal Standards & Funding for Wetland Mapping National Data Sets & Information

NWI+

- NWI+ Data & Information LLI/W Classification NWI+ Data Layers
- NWI+ Mapper
- NWI+ Reports

States

State Wetland Mapping Summaries

State Wetland Program Websites & Data

Training

Wetland Mapping Training

Reports and Publications

Reports & Publications

What is NWI+?

NWI+ was a regional initiative by the Northeast Region of the U.S. NWI+ Fish and Wildlife Service's NWI Program. It was supported by the NWI through regional. mapping projects funded by the U.S. Fish and Wildlife Service and federal and state cooperators from the mid-1990s to 2015. It began as a regional demonstration initiative in how NWI data could be enhanced with hydrogeomorphic attributes for landscape position, landform, water flow path, and waterbody type (LLWW descriptors) to increase the functionality of NWI data for better characterizing wetlands, for predicting wetland functions at the landscape or watershed level, and for assessing the impact of wetland changes on wetland functions. The expanded database and its outputs were called NWI+ data as the results go beyond the standard NWI mapping. Production of NWI+ data was a special project of the NWI with work mostly in the Northeast Region but also undertaken by some states (e.g., Colorado, Georgia, Montana, and New Mexico) in other Regions when they were updating NWI data. While the demonstration was successful and NWI+ or similar data

Wetlands One-Stop Mapping Links by Subject

NWI

National Wetlands Inventory (NWI)

FWS Wetlands Mapper

Wetland Primer

Federal Standards & Funding for Wetland Mapping

National Data Sets & Information

NWI+

NWI+ Data & Information LLWW Classification NWI+ Data Layers NWI+ Mapper NWI+ Reports

States

State Wetland Mapping Summaries

State Wetland Program Websites & Data

Training

Wetland Mapping Training

Reports and Publications

Reports & Publications

Other Mapping & Wetland Resources

Other Resources

Wetland Plant Community Information Wetland Mapping Consortium Wetland Classification Image Gallery



Certificates of Participation

Who can get Certificates of Participation?

- You must be a participant during the entire <u>live</u> webinar presentation.
- You must have registered under your own name or if part of a group, verify your participation.
- You are responsible for sending the ASWM certificate to your accrediting organization.
- A link to a page with instructions will be sent to everyone who registered in an e-mail one hour after the webinar ends.
- Use the link you are sent to access today's webinar certificate page on the <u>ClassMarker</u> <u>site</u>.

Using *ClassMarker* to Download your Certificate of Participation

- You will need to create a unique username and password for each certificate.
- This will take you to the "test" where you will <u>certify your participation</u>. If you certify your participation, click "yes."
- You will be prompted to download your certificate. If you cannot download, go back into *ClassMarker* using your password to print. *Do not pay twice to download*.
- Certificates are free for members and **\$25 per** certificate for non-members if claimed no later than 60 days from the live presentation. After 60 days, certificates are \$25 regardless of membership status. Certificates must be requested within one year of the live presentation.
- For assistance , please contact Laura Burchill laura@aswm.org or (207) 892-3399.



ASWM BENEFITS OF MEMBERSHIP

- Free Participation in our Member's Only Wetland Webinar Series
- Exclusive access to Member's Webinar recordings
- Free Certificates of Participation for all ASWM webinars*
- Free Subscription to the Association's bi-monthly membership newsletter, Wetland News
- Free Subscription to the Association's weekly news bulletin, Insider's Edition
- Reduced Rates for Participation in ASWM Workshops and Training Sessions
- Opportunities for Involvement in ASWM
 Committees

- Voting rights in elections of the Board of Directors
 and all issues presented to members to vote
- Access to a Robust Online Collection of Wetland References
- Access to a National Network of Wetland Professionals
- A Sense of Pride Knowing That You Have Directly Supported Active Wetland Conservation Efforts Nationwide
- Corporate group memberships (11-20+ people) also include logo placement on ASWM's website homepage with a live link
- For a detailed description of benefits, click here.

*Non-members pay a \$25.00 administrative fee for each requested Certificate of Participation.



https://www.aswm.org/join-aswm

Today's Moderators

Bill Dooley

Policy Analyst

Association of State Wetland Managers





Presenters



Meghan Halabisky, Ph.D. Conservation Science Partners and The University of Washington





Changing Over to Presenter's Computer



Questions?

Meghan Halabisky, Ph.D. meghan@csp-inc.org

Amanda Kissel, Ph.D. amanda@csp-inc.org



Thank you for your participation!



