
CNHP Urban Wetland Assessments: City of Aurora Case Study





Laurie Gilligan, Georgia Doyle, Brad Lambert, Gabrielle Smith, Lee Grunau, and Jill Handwerk. www.cnhp.colostate.edu



CNHP's Role in CO Wetlands

CNHP Mission:

Advance the conservation of Colorado's native species and ecosystems through science, planning, and education for the benefit of current and future generations.



2020 Colorado Wetland Program Plan

- Many agencies and organizations do wetland protection, research, regulation, and management
 - CPW, CDOT, CDPHE, ACOE, EPA, CNHP, others
- Urban wetlands are on their own
 Yet experience the most loss
- CNHP Colorado Wetland Information Center (CWIC)





Colorado Wetland Information Center



Wetland Types ▼

Wetland Condition -

Working in Wetlands -

Data & Tools v

Library -

CNHP Home

Data & Tools

Wetlands Mapper

Information about the Wetlands Mapper.

Floristic Quality Calculator

Information about the Floristic Quality Calculator.

Landscape Summaries

View data summaries by basin, subbasin or county.

Watershed Toolbox

Information about the Watershed Toolbox.

Wetland Plot Database

Wetland database with field-collected data from nearly 3,000 plots in wetlands and riparian areas across Colorado.





Wetland Data & Tools

Wetlands Mapper

Floristic Quality Calculator

Landscape Summaries

Watershed Toolbox

Wetland Plots Database

Related Topics

Wetland Reports

PCA Reports

County Survey Reports

Field Guides and App

Field Manuals

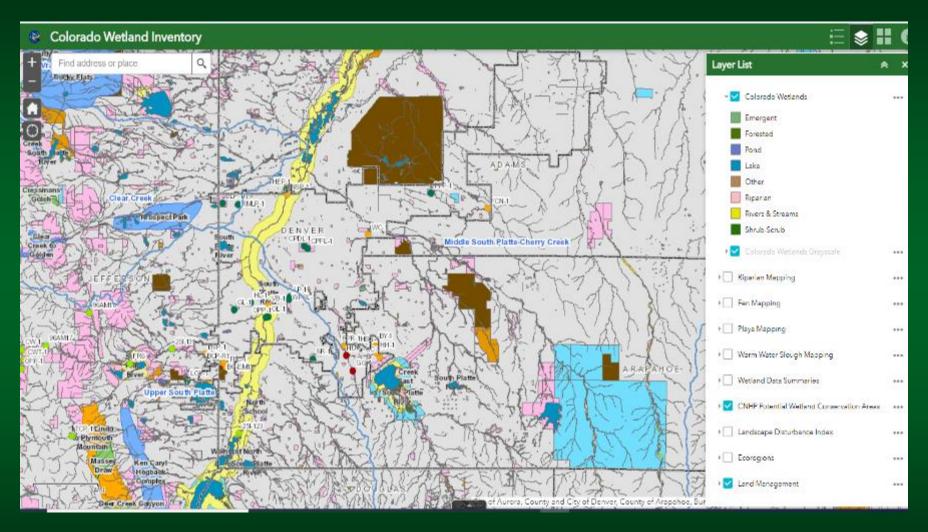
Educational Resources

Watershed Toolbox

CWIC website: https://cnhp.colostate.edu/cwic/



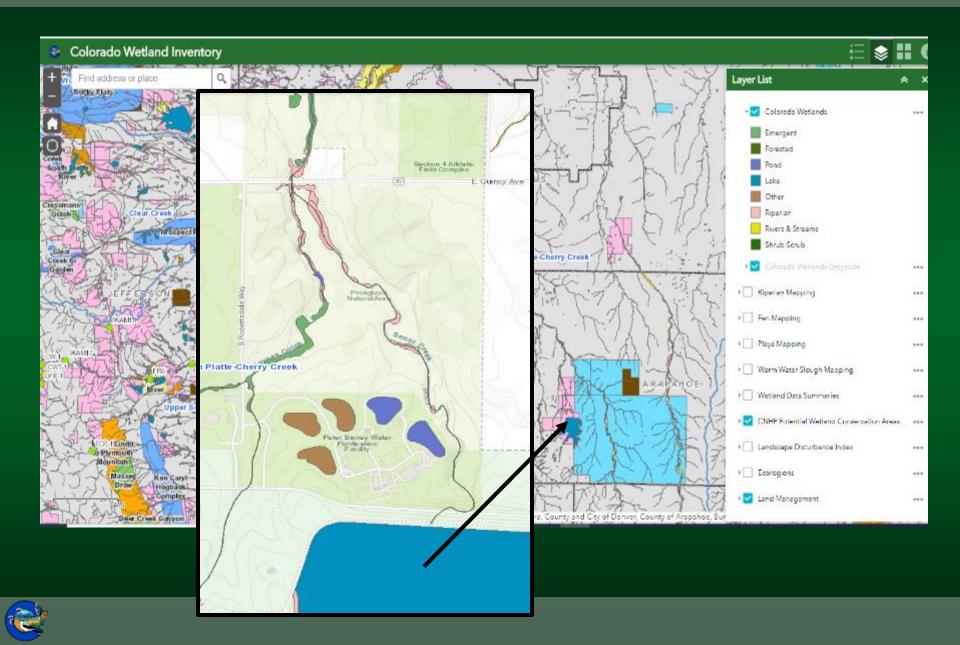
Wetlands Mapper



https://cnhp.colostate.edu/cwic/tools/mapper//



Wetlands Mapper



Aurora Urban Wetlands Study Goals

Provide current data on:

City of Aurora wetlands

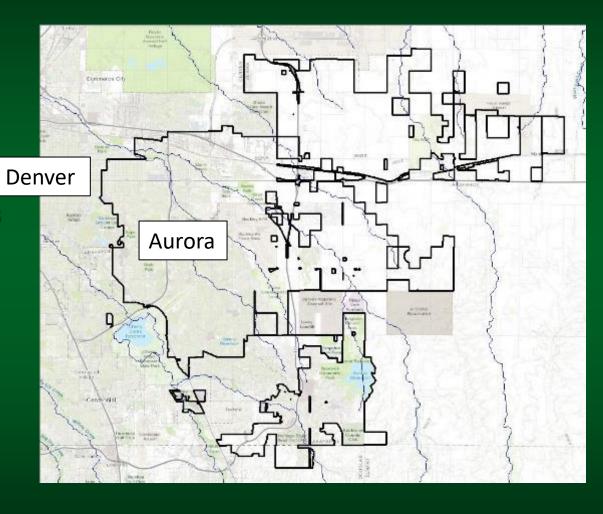
- Location
- Acres
- Type
- Critical wetland surveys
- Condition
- Values

Timeline:

2019-2021










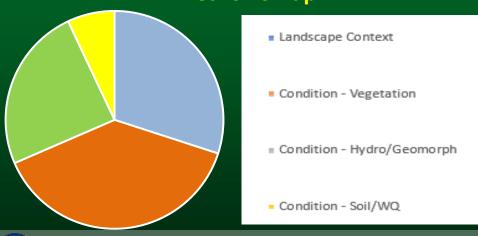
Wetland Assessment Methods: Condition



EIA Metrics (Lemly et al. 2016)

- Landscape and Buffer
- Vegetation Composition and Structure
- Hydrology Source, Hydroperiod, and Connectivity
- Substrate and Water Condition

EIA Metric Roll-up



Urban EIA Rank Interpretation

A: Uncommon and awesome!

B: High conservation value - Important native habitat support

C: Candidates for targeted restoration

D: Trajectories of concern



Wetland Assessment Methods: Social

Social Rating

Human-wetland interaction benefits

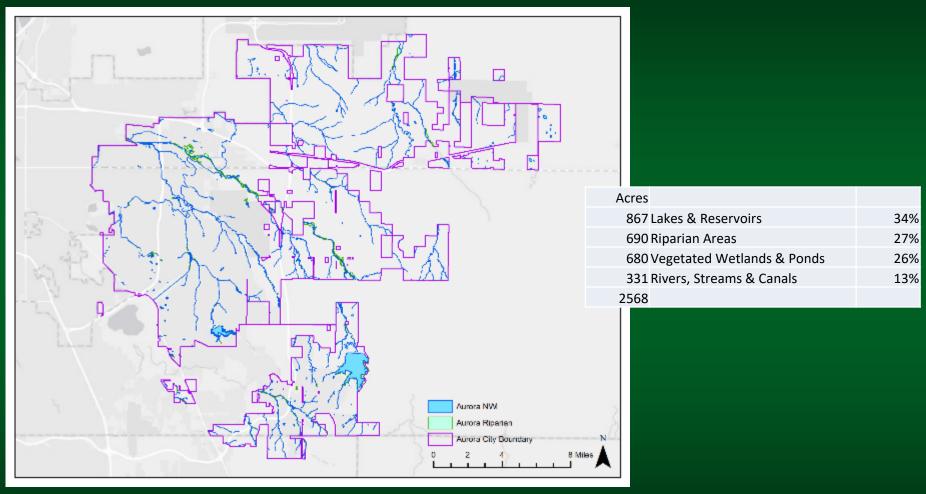
12 Point Additive Scale:

- Visitation/public access
- Population density near
- Impervious surface near
- Recreation amenities
- Education amenities
- Size





Results: NWI Mapping



https://www.fws.gov/wetlands/Data/State-Downloads.html



Targeted Wetland EIA Surveys

20 Targeted Wetland Assessment Areas (AAs)

- Rapid Surveys
- City Natural Area Boundary
- AA in one wetland ecological system at AA scale
 8 Western North American Emergent Marsh
 12 Western Great Plains Riparian



Wet meadow patches within site have high protection value









Wetlands Ranks and Scores

EIA Scores

- Mostly C's + D's.
- Riparian sites rated > depressional marshes

Size – Area/Length – mostly B's.

ID's conservation value together with EIA score

Social Rating

- ~Half high to very high.
- Med-low ratings in less developed areas









Vegetation

Common Plants:

- Characterized their wetland plant communities
- Smooth brome, cattail, willows, milkweed, Canada thistle, cottonwood

Invasives:

Noxious weeds, and cattail and reed canary grass

Native and Conservative species: C-Value Analysis

- Conserve native plant zones, and C-values 5+
 - Sedge/rush patches, wet meadow forbs







Targeted Wildlife Inventory

Northern Leopard Frog

Tier 1 Species of State Conservation Concern

Found breeding at 4 sites/ 2 natural areas

Threats

Chytrid fungus in 1 natural area.

Bullfrogs at 8 sites including chytrid-free site

These frogs were found at lower use sites, including the B site.





Trends in Wetland Gems

Beaver, Pollinators, and Native Plant Patches

• Provide valuable habitat and wetland function even in stressed wetlands Riparian length and wetland/riparian resource size







Trends in Degradation

Development, Floodplain Land Use, and Stormwater

Avoid fill/trails in wetland, and development near wetland/riparian


Changes in hydrology and wetland structure

- Monitor
- Improve connectivity
- Buffer development with green infrastructure





Historical Aerial Review





Hardworking Wetlands: Wetland Values

- Highest Social Value Score
- Popular trails, water feature
- Lengthy corridor: buffers protecting wetland
- History of land use and waste
- Erosion and sediment in channel
- Active beaver










Management Recommendations

Protect Wetlands, Riparian Areas, and Buffers
Integrate Wetland Health into Stormwater Planning
Watershed Friendly Trails and Recreation
Limit Chemicals

Monitor Cattail

Manage bullfrogs

Encourage Beaver







Wetland Planning and Stewardship


Outreach Brochure:

Aurora Wetlands Provide

- Flood control
- Improved water quality
- Continuous riparian corridor networks
- Beaver ecosystem services
- Wildlife Habitat
- Many other services!

Programmatic Development:

- Watershed planning
- Continued research and monitoring
- Outreach and education





Urban wetland inventory and monitoring is needed to plan for long-term watershed health.


Contact:

Laurie.Gilligan@colostate.edu

Funding and Support:

EPA Wetland Program Development Grant City of Aurora

Thanks ASWM for hosting this webinar.



Report and Brochure are on CNHP's Website:

https://cnhp.colostate.edu/download/documents/2020/FINALAuroraReport with appendices 0221 web.pdf

https://cnhp.colostate.edu/download/documents/0/AuroraWetlandsBrochure FINAL11x17.pdf